Welcome Pack for New Community Members



SHIRE OF GNOWANGERUP BORDEN GNOWANGERUP ONGERUP

Welcome



SHIRE OF GNOWANGERUP BORDEN GNOWANGERUP ONGERUP

Welcome to the towns of Gnowangerup, Borden & Ongerup

On behalf of the community we would like to welcome you to the Shire and we hope this welcome pack assists you to have a smooth transition into your new town.


CONTACT US

Main Administration Office:

28 Yougenup Rd, Gnowangerup, WA, 6335 P: 9827 1007 E: gnpshire@gnowangerup.wa.gov.au W: www.gnowangerup.wa.gov.au <u>www.facebook.com/ShireofGnowangerup</u> Instagram: @shireofgnowangerup

Office Opening Hours:

Monday to Friday 9:00am - 4.30pm





About the Horsepower Highway

The Highway is a dynamic route with an ever changing face with new machines being added frequently. Running along the Broomehill-Gnowangerup Road and through to the Stirling Range National Park along the Formby South, there is plenty of tractors on display! So come along and enjoy the drive!

The Horsepower Highway Map Is Live!

Another incredible achievement from the GNP360 group, saw the completion of a Google Map that has all the current tractors, their names, photos and some information on each! So jump in the car, take yourself on a Sunday drive and follow the trail from start to finish!

Be sure to click on the pop up box that appears at the bottom of the screen for photos and details on each tractor!

The Horsepower Highway (A GNP360 initiative) - Google My Maps

Travel Itinerary

Travelling from Perth? Use the website below to view the best route to view The Horsepower Highway

Travel Itinerary- The Stirling Range NP via The Horsepower Highway

Safety

The Horsepower Highway is used by trucks and cars so if you are stopping or reducing your speed to look at the tractors, please use your common sense and put safety first!

- Pull over, only when it is safe to do so and well off the road.
- Put your hazard lights on.
- Be mindful of other vehicles that may appear from around corners and be cautious of other tourists.

Contact

The Horsespower Highway is an initiative founded by the GNP 360 Co-Operative. Should you wish to contact the group or donate a tractor, please email <u>gnp.360@outlook.com</u> or message them on their Facebook Page <u>https://www.facebook.com/thehorsepowerhighway</u>



The Stirling Ranges



About 80km north of Albany, the rugged peaks of the Stirling Range abruptly rise from a surrounding landscape of lowlands, most of which has been cleared for agriculture. The range stretches east-west for more than 65km and is characterised by stark cliff

faces, magnificent views and abundant, vibrantly coloured flowering plants. No matter what time of year you arrive, there will always be some plants in bloom. The range is also home to the highest peak in the southern half of Western Australia – the 1095m Bluff Knoll.

An ideal time to visit is late spring and early summer (October to December) when the days become warmer and wildflowers are at their peak. Winter (June to August) is often cold and wet but can also offer beautiful crisp sunny days.

Visitors should come prepared for changes in weather during all seasons. Sudden cold changes may cause the temperature to drop and rain, fog or hail to set in. The Stirling Range is one of the few places in WA where snow occasionally falls.



Cultural significance

The Aboriginal name for the range, Koi Kyenunu-ruff, means 'mist moving around the mountains' – a frequently seen occurrence.

The lowlands surrounding the peaks were important sources of food for Noongar (Nyoongar) people. Women gathered roots, seeds and fruit while men hunted kangaroos, wallabies and other animals.

Plants

. The multitude of conditions enables more than 1500 species of flowering plants to exist here. Eighty species are found only in the range. The park is particularly rich in banksias, eucalypts, orchids and verticordias (feather flowers).



Eastern Lookout (Bluff Knoll car park)

Discover 'many eyes' and 'many faces' on the craggy cliffs of Bluff Knoll, a place of great significance to the traditional Aboriginal custodians of the range, the Noongar (Nyoongar) people.

Central Lookout (mid-point on Stirling Range Drive)

Take a 30-minute-return somewhat steep walk to the top of a small knoll to enjoy impressive views of surrounding peaks and the Porongurup Range to the south.

Western Lookout (Baby Barnett Hill)

Enjoy striking views of the range stretching to the east.

Mountain bushwalks, backcountry and adventure

Bushwalking and adventure activities are a great way to discover the scenic beauty and amazing features of the park, but careful planning and preparation are essential, especially when accessing remote areas.

Remember:

- All walks are steep and have uneven surfaces.
- Plan your walk based on forecast weather conditions hot and windy conditions are not ideal for walking due to the risk of bushfire and conditions may change.
 - Contact the ranger if you are considering the Stirling Range Ridge Walk, other crosscountry walks or camping overnight, and register your details at the shelter in the picnic
 - area across the road from the Bluff Knoll Road entry station.
 - Let someone know of your plans, including when you expect to return.



Bluff Knoll

(Class 4 – height: 1095m, distance: 6km return)

Allow three to four hours. Bluff Knoll is the highest peak in the southern half of WA and has the most popular trail in the park. Scale its heights to take in outstanding 360-degree views.

Mount Trio

(Class 4 – height: 856m, distance: 3.5km return)

Allow three hours. This walk includes three peaks linked by a plateau. The first third of the path is steep but the remainder is easy. It takes in sweeping views of Toolbrunup and other peaks to the south-west.

Mount Hassell

(Class 4 – height: 827m, distance: 3km return)

Allow three hours. This popular walk offers excellent views of Toolbrunup Peak.

Toolbrunup Peak (Class 5 – height: 1052m, distance: 4km return)



Allow three to four hours. This is the second highest peak in the park, with steep rocky sections near the top. It requires fitness and agility and provides magnificent views.

Walk trail classifications

Parks and Wildlife walk trails are assigned a 'class' to indicate degree of difficulty. The walk classes range from Class 1 (universal access), which is suitable for wheelchairs, to Class 5, which require walkers to be fit, experienced and suitably equipped. Check trailhead signs at the start of walks for specific information.



Visit the below website for more information

> Stirling Range National Park (dbca.wa.gov.au)









Yogergnow Malleefowl Centre

Located in Ongerup, Western Australia, Yongergnow Malleefowl Centre is a community owned and operated centre for environmental awareness and education, with special focus on conservation of the mallee bush and the endangered Malleefowl. Yongergnow is situated in the Great Southern region, approximately halfway between Perth and Esperance.

Yongergnow offers seasonal guided tours through the centre and around the two aviary's housing malleefowl.

The Centre includes a discovery area that showcases the iconic malleefowl and its habitat and the story of how this amazing bird has galvanised local community conservation and economic development activities.

Immerse yourself in the mallee bushland surrounding the centre and take a short stroll to our two large mallee bush aviaries housing Malleefowl



The Centre comprehends 5 hectares of native bush and two vermin-proof aviaries. Visitors can also access our multi-media interpretive display to learn about conservation and local history.

The retail area offers Ongerup and Malleefowl souvenirs, wildflower and bird publications and much more!

Yongergnow – Australian Malleefowl Centre is a multipurpose facility dedicated to the Malleefowl conservation and local community development.

The name Yongergnow is made up from the Noongar words 'yonger' (male kangaroo) and 'gnow' (Malleefowl). 'Yonger' represents the location in Ongerup (place of the male kangaroo), and 'gnow' -the centre's objective to protect the Malleefowl. The Noongar words were chosen to represent Yongergnow's ties with the local Aboriginal community.

Visitors Information	Entry Fee:		
	Adult (16+)	\$12.00	
Opening Hours	Child (6-15)	\$5.00	
Monday: CLOSED			
Tuesday: 9 AM – 4 PM	Concession	\$10.00	
Wednesday: 9 AM – 4 PM			
Thursday: 9 AM – 4 PM	Family (2 adults & up to 4 children)	\$30.00	
Friday: 9 AM – 4 PM			
Saturday: 9 AM – 4 PM			
Sunday: CLOSED	Groups (8 or more people and booked in advance)	\$10.00 per person	
Closed on Public Holidays	booked in advance)		
Café Open 9 AM – 2:30 PM Tuesday – Saturday			

Mount Trio Bush Camp & Caravan Park

Mt Trio Bush Camp & Caravan Park is situated in a peaceful natural bush enclave on a working farm.

Walk trails are marked on most of the mountains in the Range and are a showcase of fauna, birdlife, geology and flora, including incredible seasonal orchids and beautiful wildflowers.

During September and October, Guided Wildflower Orchid Walks operate daily and leave the camp lounge at 8.30am. Bookings are essential. These walks are graded 'easy' and explore the surrounding bushland. Over 100 species of orchids have been discovered over the years.

The indoor/outdoor camp lounge with a lovely cosy wood heater provides shelter from cooler nights. Also, it's a wonderful place to relax during the day. The lounge has a long history and has been lovingly restored from an old mine site and local farm.

Maps and information on mountain walks is available @ StirlingRangeTrails.com.au and in our Information Room.

ADDRESS: 4850 Salt River Road Amelup (Stirling Ranges) WA 6338

Ph: 0499 714 704 Monday – Friday 9am to 3pm https://mttrio.com.au/





Gnowangerup Aboriginal Museum & Keeping Place

This museum shows the history of the indigenous people associated with the local Mission and Stirling Range, who used the plains as hunting grounds for thousands of years. Built from local bricks by builder Charlie Parker in 1913. It was home to many people in the area. If the building could talk it would tell you how it was......

- A new home for the Baptist pastor Reverend Edward Clugston, who lived there until 1919.
- A sanctuary for returned soldier Alfred Strachan, local tailor, and his wife Elizabeth in the early 1920s.
- A boarding house run by Mrs Jack Moran in the later 1920s.
- A much loved home of George Hendry, storekeeper, and his family for over four decades.
- A hive of activity and ideas when, in 1972, it became the Gnowangerup Noongar Centre, owned and run by the New Era Aboriginal Fellowship.
- Left vacant and fell into disrepair after the new hall, which became the Aboriginal Noongar Centre, was built next door in 1989.
- Saved from demolition in 1994 when the Gnowangerup Historical and Preservation Society banned together to try to turn it into a Noongar and Pioneers Museum.
- Recognised on the Shire of Gnowangerup Municipal Inventory of historic buildings in 1996
- Renovated for its new purpose as a Noongar heritage centre, training local Noongar men in building skills during renovation in 2010 and 2011.





Entered, in May 2012, into the Western Australian State Heritage Register, in recognition of its importance as the first Aboriginal non-government rural support centre.

For more information

Contact the Gnowangerup Aboriginal Corporation Chair, Robbie Miniter on 0439 982 008.

Aylmore Mineral Springs





The Aylmore Mineral Springs is located at the northern end of town, along Park Road and is set amongst a beautiful picnic & BBQ area. The high iron content in the water accounts for the unusual colour. The spring slows at over 2 litres per second.

Nobarach Playground, Gnowangerup Community Park



Location - Yougenup Roard Gnowangerup (opposite primary school)

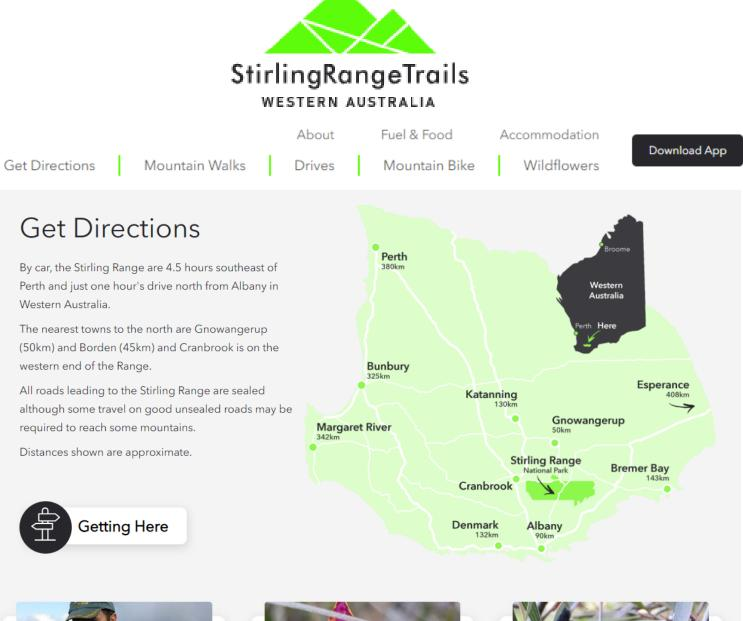
The park is a great place to stop and enjoy the surroundings. It features a playground, BBQ and toilet facilities among beautiful gardens.

Hours of Operation: From: 7:00 AM To: 8:00 PM

Restrooms Available: yes Recommended for travellers?: yes BBQ Area?: Yes Entrance Fee: Free Playground Owned/Managed By: Shire of Gnowangerup

Stirling Range Trails Website and Phone App

https://www.stirlingrangetrails.com.au/





Mt Trio Guided Wildflower - Orchid Walks



Hidden Treasures Orchid & Wildflower Tours



Hidden Treasures Dawn & Dusk Bird Walks

Community Resource Centers and Libraries

Gnowangerup CRC

47 Yougenup Road Gnowangerup WA 6335

Phone: 08 9827 1635

manager@gnowangerupcrc.com.au

OPEN: 9.00am – 4.00pm Monday - Friday CLOSED: Saturday & Sunday




Gnowangerup Library

47 Yougenup Road Gnowangerup WA 6335

Phone: 08 9827 1635

library@gnowangerup.wa.gov.au

OPEN: 9am – 4.00pm Tuesday – Friday CLOSED: Saturday's & Sundays



Community Resource Centers and Libraries

Yongergnow-Ongerup CRC

Lot 260 Jaekel Street

ONGERUP WA 6336

Phone: 08 9828 2325

manager@ongerupcrc.net.au

OPEN: 9am - 4 pm Tuesday- Saturday CLOSED: Sunday & Monday





Ongerup Library

Lot 260 Jaekel Street ONGERUP WA 6336

Phone: 08 9828 2325

ongerup@crc.net.au

OPEN: 9am - 4 pm Tuesday- Saturday CLOSED: Sunday & Monday



Community Resource Centers and Libraries

Gnowangerup Community Resource Center 2024 School Holiday Activity Program





Come and join the Gnowangerup & Districts Toy Library

Location: inside the Gnowangerup CRC

<u>Cost</u>: Families: \$40 per financial year Grandparents: \$10 per financial year

How to join: complete a google form. The link for this can be found on our Instagram or Facebook page

<u>What toys do we have?</u> This is just some of them....

• Connetix

Puzzles

• Animals

- Dress ups
 - Kinderboard
 - Ride on cars
- Tool bench
- Mini slide
- Board games
- Soccer goals
- Bikes
- Blocks
 - Dolls
 - Walker
- Table and chairs
- Train tracks set
- Mini trampoline
- Musical toys
- Play kitchen
- Push along vehicles
- Educational games



Contact us: gnowangeruptoylibrary@gmail.com Or via Facebook or Instagram



Gnowangerup



Gnowangerup Sporting Complex

Strathhaven Road, Gnowangerup WA 6335

The Gnowangerup Sporting Complex is the home of sport and recreation in the Gnowangerup town. In 2016 the Gnowangerup Community Swimming Pool was relocated to the site.

Run by a fantastic group of volunteers the facility has many sports to offer and a great conference/meeting room.

Facilities

Main Function Room: The function room is licensed to hold 400 people, with tables and seating for approximately 110. It is complete with a sound-system and projector. The highly versatile space is suitable for events of all kinds, from conferences, meetings and private functions/events.

Kitchen: The large commercial kitchen would please any event caterer and is complete with large cool room and a spacious bar area.

Sporting Facilities: The Gnowangerup Sporting Complex consist of multi-purpose hockey/tennis courts, cricket practice nets, football oval, two indoor netball/basketball courts.

Gym: The facility has a great gym that is accessible 24/7.

Contact: Email - gnpscmanager@gmail.com or call Penny Wells on 0427072393



Gnowangerup Hockey Club

Geena Batchelor – <u>secretary.ghlc@outlook.com</u>



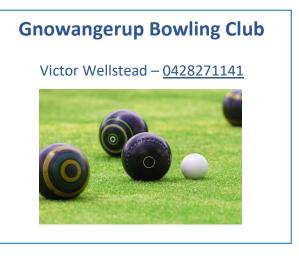


Gnowangerup Tennis Club

Christopher Wise – <u>christopher1wise@hotmail.com</u>













Gnowangerup Gym Membership

Penny Wells - 0427072393



Borden



Borden Pavilion

Stone Street, Borden WA 6338

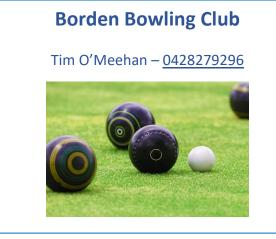
Rebuilt in 2003 the Borden Pavilion is a proud and well utilised community space, providing an outstanding venue for various social, sporting and corporate events throughout the year.

Borden Pavilion is located centrally within the Shire of Gnowangerup, just 30 kilometres from the Stirling Range National Park, making it one of the premier regional function venues in the Great Southern.

From fitness classes to floral workshops, agricultural seminars to corporate sundowners, live music concerts to community sporting events, Borden Pavilion is the ideal venue for an event of any kind.

Check them out on Facebook for current news and events. Borden Pavilion | Borden WA | Facebook

Contact – Dimity on 0401915016



Borden Golf Club

William Bungey – <u>0428276017</u>



Active Farmers		
Ongerup		
Dimity Creagh – <u>0448233985</u>		
Gnowangerup		
Boyd – <u>0427990531</u>		
Borden		
Geena Batchelor – <u>0448281158</u>		
ACTIVE FARMERS Powered by Corpears		

Ongerup



Ongerup Sporting Complex

Jaekel Street, Ongerup WA 6336

Ongerup Sporting Complex main building has a capacity of 200pax, with bar and kitchen facilities. This area is ideal for meetings and social gatherings & fitness classes.

The Complex has a large football oval and play ground

In 2021 we will have a multipurpose room at the back of the Complex which will serve as a Day-care every Friday, operated by Gnowangerup Occasional Day-care. This versatile room can also be used as a crèche if you have a function/meeting in main Complex room or are ideal to hold children's birthday's and small group meetings.

Contact - ongerupsportingcomplex@gmail.com



Ongerup Bowling Club

Vicki O'Neill – <u>0428282282</u>



Ongerup Tennis Club

Sandy Vaux – <u>0428282941</u>



Pilates Classes

Dimity - 0448233985 <u>https://www.facebook.com/sweat.inthe.sti</u> <u>cks</u> Sweat in the Sticks FITNESS WITH DIMITY

Ongerup Gym Membership

Ongerup CRC - <u>98282325</u>



Pubs And Cafés

Little Love Groves Café

Opening Hours Tuesday – Friday 9am to 2pm Yougenup Road, Gnowangerup



Borden Tavern

Opening Hours Mondays Closed Tuesdays to Sundays 4pm – late Kitchen opens at 6pm 13 Moir Street, Borden



Yongergnow Malleefowl Centre Café

Opening Hours Tuesday – Saturday 9am – 2.30pm Lot 260 Jaekel St, Ongerup WA 6336



Ongerup Hotel

Opening Hours Wednesday –Sunday 3pm - Late 45 Jaekel Street, Ongeurp



Pubs And Cafés

Bluff Knoll Cafe

Opening Hours Thursday 8am – 4pm Friday & Saturday 8am – 6pm Sunday & Monday 8am – 4pm 8620 Chester Pass Road Amelup 6338 jacqui.m.thomas@hotmail.com



Gnowangerup Roadhouse Opening Hours Monday to Sunday 6:30am – 8pm Kitchen closes at 7:30pm Yougenup Road, Gnowangerup



Gnowangerup Hotel Opening Hours Monday – closed Tuesday: 3pm to 7pm Wed – Sun: 3pm to late Restaurant – 6pm to 8pm Wed – Sun 7 Allardyce Street, Gnowangerup, WA, Australia



Health and Medical

Gnowangerup Medical Practice

32 Mcdonald Street, Gnowangerup WA 6335 Ph: 98271116 10am – 5pm Monday – Friday



Child & School Community Health Service & Health Nurse

Yougenup Road, Gnowangerup WA 6335 Ph: 98217255 Email: Amber.Crichton@health.wa.gov.au





Chaplin & Drug and Alcohol Services

Gnowangerup District High School Ph: 98272100

Health and Medical

Southern AgCare INC &

Counselling Servicing

PO Box 105 Gnowangerup 6335 Ph: 98271552 Email: <u>southernagcare@westnet.com.au</u> <u>www.southernagcare.org.au</u> SOUTHERN AGCARE

Counselling and Support for Rural People

OUR COUNSELLORS ARE CONFIDENTIAL, MOBILE AND FREE

- INDIVIDUAL COUNSELLING
- FAMILY COUNSELLING AND SUPPORT
- COMMUNITY SUPPORT SERVICES

Servicing the Shires of Gnowangerup, Jerramungup, Kent, Katanning, Broomehill/Tambellup, Woodanilling, Cranbrook, Kojonup, West Arthur, Wagin, Dumbleyung, Lake Grace and Plantagenet

SELF REFERRLALS ARE ACCEPTED

Referral forms available at www.southernagcare.org.au or by emailing admin@southernagcare.org.au


Southern Agcare Inc PO BOX 105 Gnowangerup WA 6335 98271552

> Proudly supported by Department of Communities Child Protection and Family Support

Motion Physio and Pilates Classes

39 Yougenup Road, Gnowangerup WA 6335

Phone: <u>0459 910 706</u> Email: <u>motionphysiopilates@gmail.com</u> Hours Mon 12:00 pm – 05:00 pm Tue 09:00 am – 06:00 pm Wed 07:00 am – 02:00 pm Thu 08:00 am – 05:30 pm



Health and Medical

Gnowangerup Chiropractor

Gnowangerup Community Resource Centre Ph: 98000670 By Appointment Only



Graham Shipway - Visiting Optomitrist

Gnowangerup CRC Conference Room

To secure your appointment go online and book using our automated booking system

https://calendly.com/upt.../gnowangerup-optometrist-visit...



EYE TESTING At The CRC

Bulk Billed to Medicare

Buy One Get One Free Lots of frames to choose from

Education And Childcare





Centre	Opening Dates & Times	Contact
Day Care Gnowangerup Family Support Association	8am – 4pm Tuesday – Friday School Term	Lot 87 Aylmore Street, Gnowangerup 9827 1454 nobarach@gfsa.org.au
Gnowangerup District High School	9am – 3pm Monday – Friday School Term	61 Yougenup Road, Gnowangerup 9827 2100 gnowangerup.dhs@education.wa.edu.au
Gnowangerup Playgroup	9.30am Wednesday's School Term	Gnowangerup Sporting Complex Strathaven Road, GNOWANGERUP Western Australia 6335 gnowangerupplaygroup@gmail.com
Ongerup Primary School	9am – 3pm Monday – Friday School Term	12 Lamont St, Ongerup 9828 3200 ongerup.ps@education.wa.edu.au
Borden Primary School	9am – 3pm Monday – Friday School Term	Stone Street, Borden Borden.PS@education.wa.edu.au
Borden Mobile Childcare	8.45am – 4pm Monday's School Term	Borden Pavilion <u>bordenchildcare@gfsa.org.au</u> 0457917420





Churches and Religious Groups

Gnowangerup Community Church

Gnowangerup Community Church

Phone – 0411347550

Email info@gnowangerupcc.com.au

Facebook www.facebook.com/gnowangerup/ communitychurch

Gnowangerup ST Mary's Anglican Church



Phone – 98271036

Email - janhouse@bigpond.com

Volunteer Groups & Committees

Group Name	Contact
Gnowangerup Volunteer Ambulance Services	Robin - 0487569673
Gnowangerup Volunteer Fire Brigade	Michaela - 0410264686
Ongerup & Borden Volunteer Bushfire Brigade	Gnowangerup Shire Office - 98271007
Gnowangerup Heritage Group	Edith Robertson - 0417 929461
Gnowangerup Men's and Ladies Shed	gnp_mens_shed@outlook.com
Gnowangerup P&C Committee	gdhs.pandc@gmail.com
Ongerup P&C Committee	Emily O'Meehan - 0438331217
Borden P&C Committee	bongy@bordernet.com.au
Ongerup Women in Farming Enterprise (WIF)	slee@wn.com.au
Yougergnow Australian Malleefowl Centre	visitor@yongergnow.com.au
North Stirling Pallinup Natural Resource INC (NSPNR)	nspnr@nspnr.com.au





Australian Men's Shed Association

Accommodation

Des and Karen Murray's bed and breakfast

2 Searle Street Gnowangerup

0400 885 405





Yougenup Road Villa 37 Yougenup Road Gnowangerup 0428 650 409

Gnowangerup Caravan Park Richardson Street Gnowangerup 9827 1109



Accommodation



Gnowangerup Hotel/Motel

7 Allardyce Street Gnowangerup

9827 1013

Borden Guesthouse and lodge

John Street Borden

0429 179 234





Ongerup Caravan Park 11 Walker Street Ongerup 0458524342/98282090

Mt Trio Caravan Park

4850 Salt River Road Amelup

0499714704



Accommodation



Ongerup Hotel

24 Lamont Street Ongerup 6336 – 98282001

Ongerup Duplex

Carpenter Street Ongerup 6336 – 0428 282 941

Stirling Range Retreat

8639 Chester Pass Road Stirling Range National Park

98279229





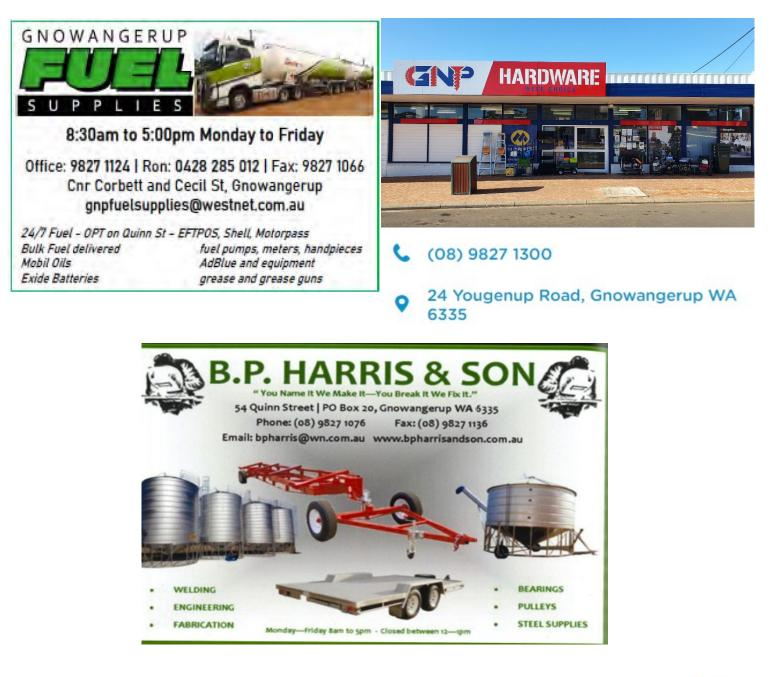
The Lily

9793 Chester Pass Road Amelup WA

98279205









- 🖂 sales@duraquip.com.au
- 1800 27 1800
- Regional Branch
- PO Box 1/102 Cecil St.
- Gnowangerup WA 6335





AFGRI Equipment -Gnowangerup



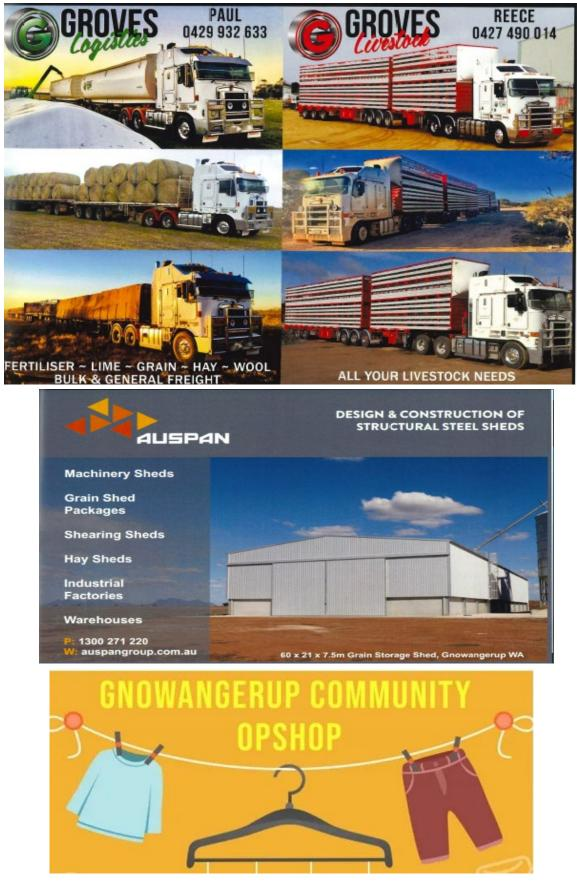
10 Yougenup Road, Gnowangerup, WA, 6335

https://afgri-equipment-gnowangerup.stihl-dea ler.com.au/en-au/

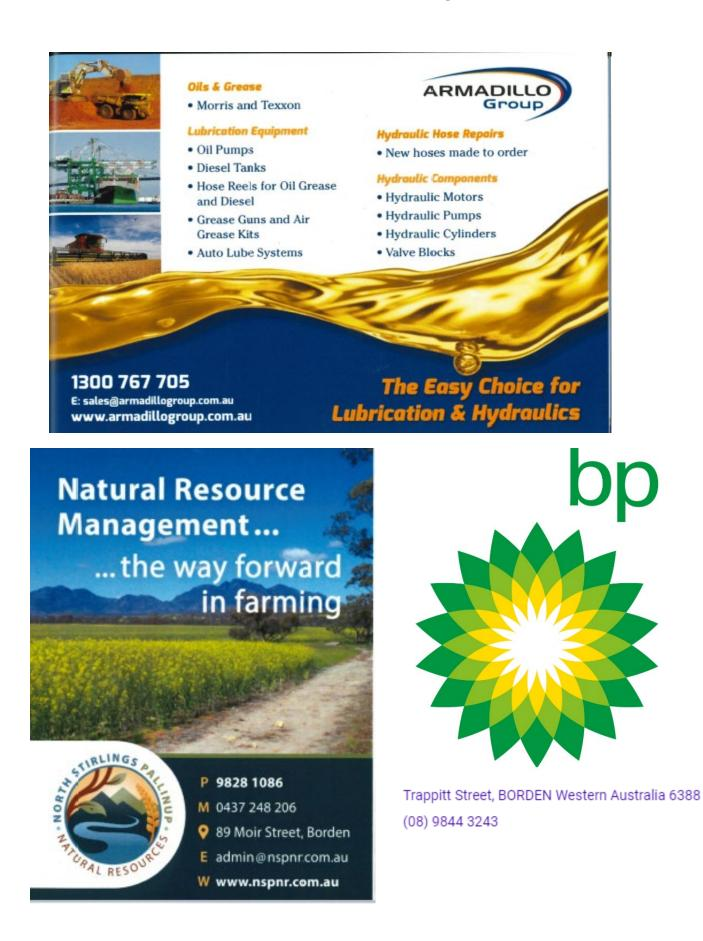
(08) 9827 1207



🤳 (08) 9827 1109



St Margaret's Anglican Church Yougenup Rd , Gnowangerup, WA, Australia, Western Australia









36 Eldridge Street, Ongerup, 6336

OPENING HOURS: Monday - Friday 8 am - 5.30 pm Saturday 8 am - 12 noon

Phone: 98 282 288 Fax: 98 282 008 Mick: 0427 641 044 Harry: 0400 184 764 Deb: 98 282 288

General Store Email: generalstore@ongerup.com.au

Farm Supply Email: farmsupplies@ongerup.com.au

GROCERIES & GENERAL STORE

Weekly Fresh Fruit & Vegies, Meat, Post Office, Liquor, Giftware, Stationery, Hardware, White Goods, Bottled Gas

FARM SUPPLIES

Cropping Chemical, Animal Health, Fencing, Water Supplies, Industrial Gases, Batteries & Oil, V-Belts, Steel Supplies

Ongerup Farm Supplies are Agents for Primaries Merchandise, Primaries Livestock, Summit Fertiliser, Elgas, Bennetts Batteries & Oil, BOC Gas



Borden Post Office

15 Moir Street, BORDEN, WA, 6338

(08) 9828 1045



Address:

43 Eldridge Street Ongerup Western Australia

Get Directions



Community Bank Tambellup

Address:

36 Norrish Street Tambellup WA 6320

Ph: (08) 9825 1333 Fax: (08) 9825 1444

Operating Hours: Tue,Thu 9:30am-12:00pm, 12:30pm-4:00pm

